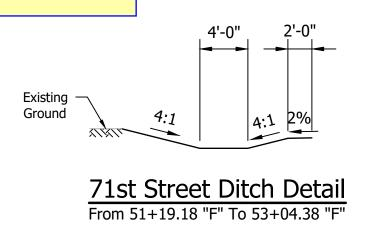
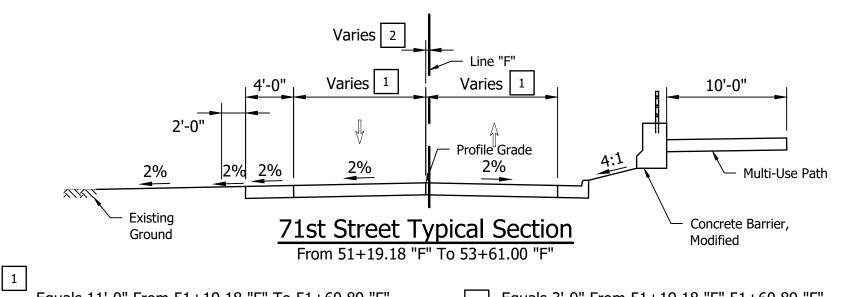
East 71st Street Multi-Use Trail



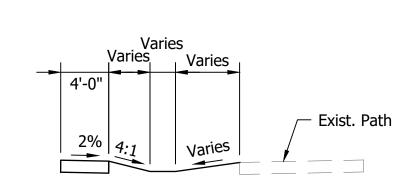


Equals 11'-0" From 51+19.18 "F" To 51+60.89 "F"

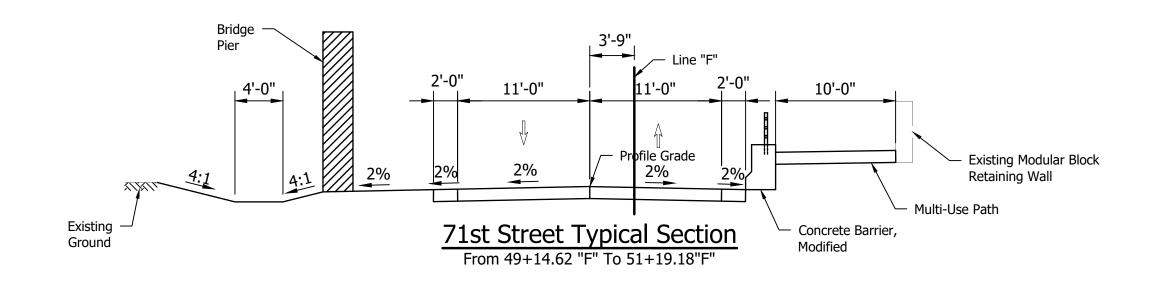
Varies 11'-0" to 11'-7" From 51+60.89 "F" To 53+61.00 "F"

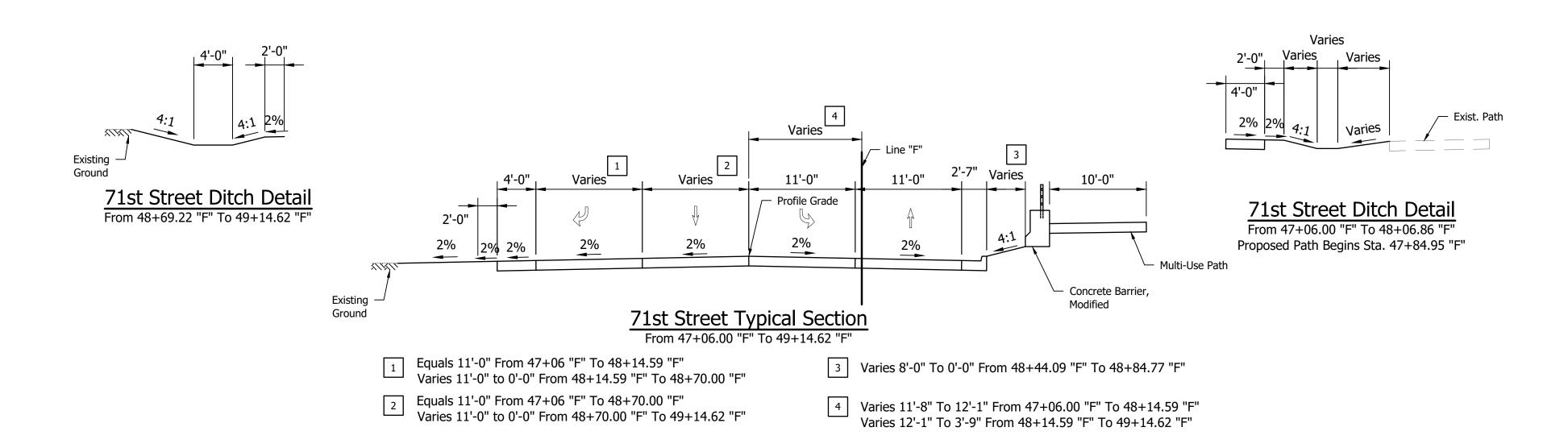
Varies 3'-9" From 51+19.18 "F" 51+60.89 "F" To 53+61.00 "F"

Varies 3'-9" to 0'-3" From 51+60.89 "F" To 53+61.00 "F"



71st Street Ditch Detail
From 52+37.56 "F" To 53+61.00 "F"
Proposed Path & Concrete Barrier End Sta. 51+49.55 "F"









				INDIANA DEPARTMENT OF TRANSPORTATION	HORIZONTAL SCALE	BRIDGE FILE
RECOMMENDED					AS SHOWN	
FOR APPROVAL					VERTICAL SCALE	DESIGNATION
	DESIGN ENGINEER DATE				AS SHOWN	1400075
DESIGNED:	AJA DRAV	DRAWN:	JNII	TYPICAL	SURVEY BOOK	SHEETS
		DRAWN.				40 of 1675
CHECKED:	WRC	CHECKED:	WRC	SECTIONS	CONTRACT	PROJECT
					R-38526	1400075

